CRT Updates

Public Meeting 18 January 2023

By Jim Gordon

Treasurer, Citizens for Regional Transit



Amherst Extension Beginning Engineering Design



City and Town Boundaries

0.375 0.75

1.5



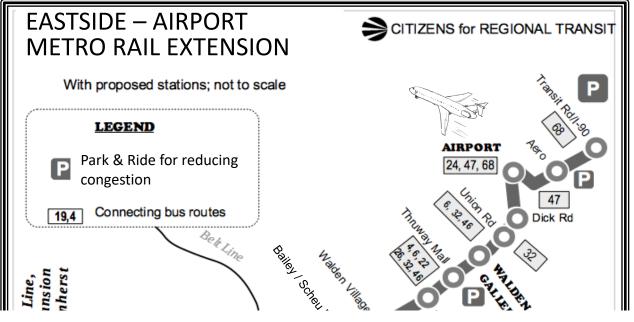
DL&W Extension Under Construction!

Still on target? This spring?

Image Source: NFTA

Image Source: NFTA

Proposed Eastward Extension



(on existing, publicly-owned rights-of-way)

Alternative to Kensington Expressway Amtrak (north, we Clinton 2,23 Michigan ' Riverworks ORCENTI CASINO LARKINVILLE 15, 23 Elk 14, 16 Diagram by Seth Triggs, First Ward Citizens for Regional Transit 14, 16 www.citizenstransit.org 14,16 14, 16, 18 Version 1.3: 1 October 2019

GBNRTC /NFTA/City of Buffalo Equitable Transit-Oriented Development (eTOD) Projects


LLSC WESTERN NEW YORK

LaSalle Station Utica Station Delavan Station



Panel discussion with German Government representatives

US State Department

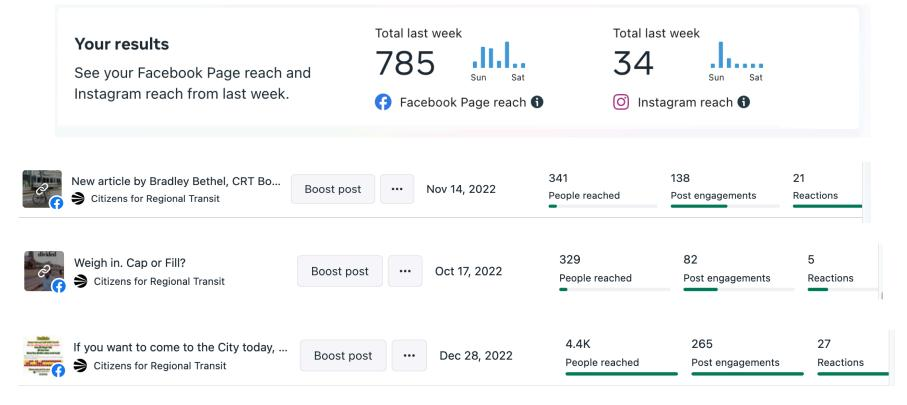




Is there public support?



CRT Social Media Impact Skyrockets!

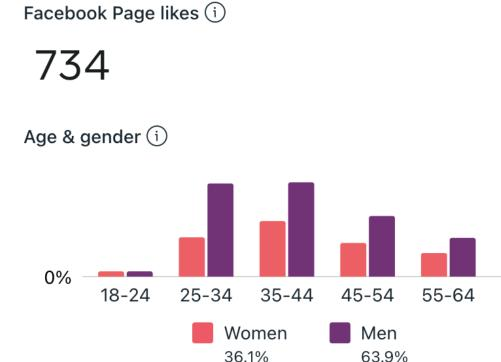




CRT Social Media Impact Skyrockets!

65+

Audience (i)



49

Instagram followers (i)





CRT Social Media Impact Skyrockets!

Reach

Compare your reach from this period to the previous one.

Facebook Page reach (i)

5,708 ⁺ 468%

Instagram reach (i)

<u>39 1 77.3%</u>





CitizensTransit.org

1,901 Tweets



CitizensTransit.org

@WNYTransit

The purpose of the organization is to build an understanding of the benefits of transit in Buffalo, Western New York, and beyond.

98 Following 264 Followers

CRT Membership is up!

Helps with the budget but we need donations



Announcing!

East Buffalo Airport Metro Rail Extension Analysis



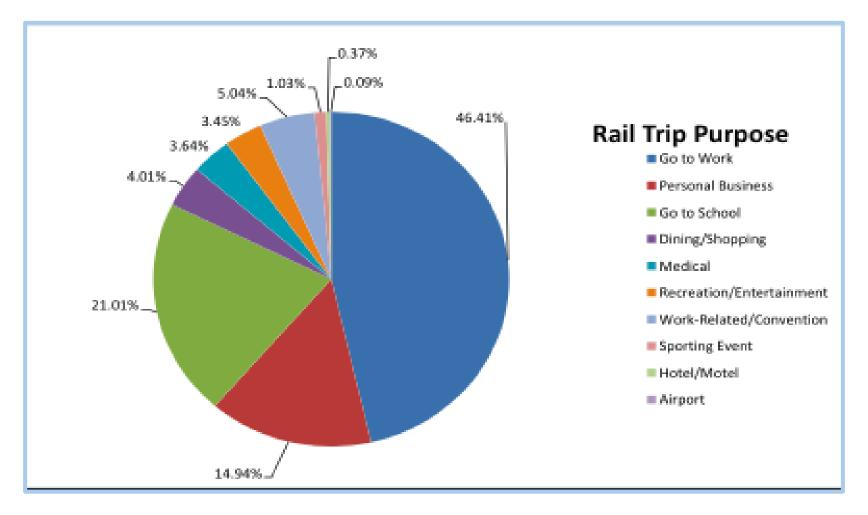
Updated 2022 by DARSHANA SUBRAMANIAM CORNELL UNIVERSITY HIGH ROAD FELLOW

Original Work by ELIZABETH TABER 2021



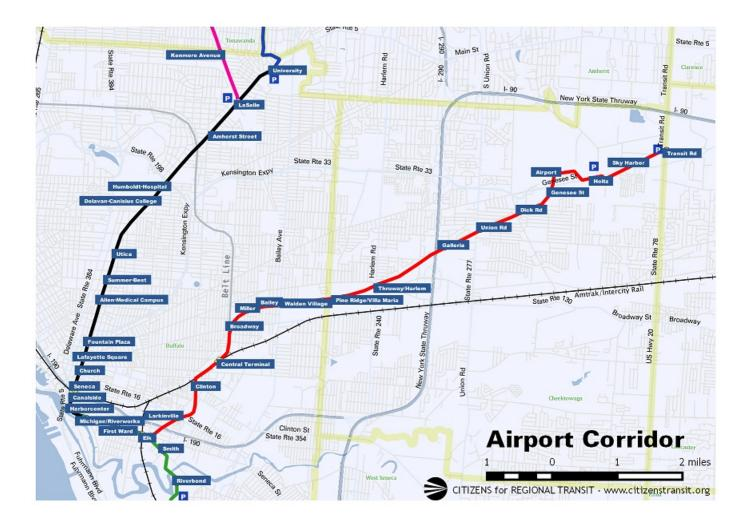
Credit: NFTA

66 Pages of Facts and Analysis





From Downtown to Lancaster





Question #6: Where would you expand public transit to?

Citizens were free to respond to this question with as many or as few locations as they wanted.

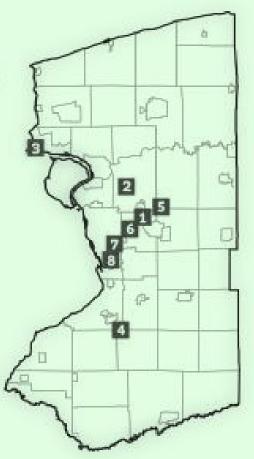
Citizens chose the Airport, UB North Campus, and Niagara Falls most often as the destinations they would like to see public transit expanded to. While transit includes light rail, street cars, and bus rapid transit, many citizens responded that the existing Metro Rail should be expanded to connect these locations. Other destinations that appeared frequently often had large concentrations of employment and/or residences.

Where would you expand public transit to?

Destinations citizens wanted public transit expanded to

Airport
UB North Campus
Niagara Falls
Southtowns
Northtowns
Walden Galleria
Central Terminal
Larkin District

n = 157





Download the Report



The World's Greatest Waterfront



Transit and the Environment

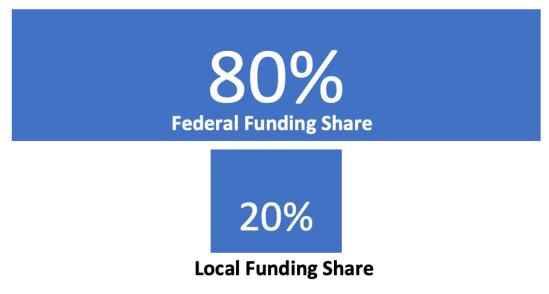


Mobility Justice



The Biggest Inequity

Road and Highway Projects get Priority



Federal share for transit is less than 50% To be equitable, Transit funding must be shared the same as road and highway funding



Conclusion



Let's Connect our Region with Transit





Image courtesy for Dan Leonard, Economic Development Director at the Buffalo Niagara Partnership

Toronto – Hamilton - Buffalo-Niagara

Population = 8 million, GDP = \$400 billion Canada's impact on WNY Economy = \$900 million

Source: Gallagher, Loomis and Balsom. Planning must begin for opening U.S.-Canada border. Another Voice. The Buffalo News. 11 May 2021.



CITIZENS for REGIONAL TRANSIT

References and Links to Sources

